# Posidonomya (Bivalvia) from Northwest Peninsular Malaysia and Its Significance

(*Posidonomya* (Bivalvia) dari Barat Laut Semenanjung Malaysia dan Kesignifikannya)

**BASIR JASIN\*** 

# ABSTRACT

Posidonomya is common in the Kubang Pasu and Singa Formations in northwest Peninsular Malaysia. It was discovered from the red mudstone layers (redbeds) in many localities in Langkawi Islands, Perlis and Kedah. Previous studies suggested that the age of Posidonomya ranged from Middle Devonian to Carboniferous. Posidonomya beds in Kedah and Perlis are located above the Tournaisian radiolarian chert layers. The age of Posidonomya from Peninsular Malaysia is comparable to those of Europe, Morocco, Turkey and South China which range from Tournaisian to Serpukhovian, Early Carboniferous. The fossil specimens exhibit morphological features closely related to Posidonomya becheri Bronn. Two taxa were identified namely Posidonomya becheri Bronn and Posidonomya cf. kochi (von Koenen). The occurrence of Posidonomya indicates that the age of the lower part of the Kubang Pasu and Singa Formations is Early Carboniferous. Its geographic distribution formed a wide paleobiogeographic province in the Paleo-Tethys. The province was located in the warm tropical-subtropical climatic zone. Therefore, Posidonomya can be a good indicator for warm climate. Its wide distribution and short stratigraphic range make it a good index fossil for the Early Carboniferous.

Keywords: Early carboniferous; paleobiogeography; Posidonomya; redbeds; stratigraphy

# ABSTRAK

Posidonomya banyak ditemui dalam Formasi Kubang Pasu dan Formasi Singa di baratlaut Semenanjung Malaysia. Ia dijumpai dalam lapisan batu lumpur merah di beberapa lokaliti di Kepulauan Langkawi, Perlis dan Kedah. Kajian terdahulu mencadangkan usia Posidonomya berjulat dari Devon Tengah hingga Karbon. Lapisan Posidonomya di Kedah dan Perlis terletak di atas lapisan rijang yang mengandungi radiolaria berusia Tournaisian. Usia Posidonomya dari Semenanjung Malaysia setara dengan yang terdapat di Eropah, Maghribi, Turki dan China Selatan yang berjulat dari Tournaisian hingga Serpukhovian, Karbon Awal. Spesimen fosil memperlihatkan fitur morfologi berkait rapat dengan Posidonomya becheri Bronn. Dua takson dikenal pasti iaitu Posidonomya becheri Bronn dan Posidonomya cf. kochi (von Koenen). Kewujudan Posidonomya menunjukkan bahagian bawah Formasi Kubang Pasu dan Formasi Singa berusia Karbon Awal. Sebaran geografinya membentuk satu wilayah peleobiogeografi yang luas dalam Palaeo-Tethys. Wilayah ini terletak dalam zon iklim panas tropika-subtropika. Oleh itu Posidonomya boleh dijadikan penunjuk iklim panas. Taburannya yang luas dan julat stratigrafi yang pendek menjadikannya fosil penunjuk yang baik untuk Karbon Awal.

Kata kunci: Karbon awal; lapisan merah; paleobiogeografi; Posidonomya; stratigrafi

#### INTRODUCTION

Bronn (1828) coined the term *Posidonia* for the bivalves he discovered near Herborn, Germany. The name *Posidonia* was first used by König (1805) for a sea-grass which is commonly found in the temperate regions. Bronn (1837) proposed *Posidonomya* as a replacement name for the preoccupied genus *Posidonia*. *Posidonomya* is supposed to be a valid nomenclature for the Bivalvia but the genus *Posidonia* has been retained by some paleontologists such as Amler (2004), Amler and Winkler Prins (1999), Cox et al. (1969), Hoşgör et al. (2012) and Okan and Hoşgör (2007).

*Posidonomya* is a thin-shelled bivalve which was commonly found as imprints on the bedding surface of mudstone and very rare on the sandstone. The thin-shells

are easily dissolved. Most of the fossils are found as tectonically deformed. It is very difficult to find the wellpreserved specimens. The identification of the genus is based on the external features only such as overall shape, presence of concentric growth lines and the position of an umbo.

In the earlier works, *Posidonomya* Bronn *sensu lato* was considered to have a stratigraphic range from Early Carboniferous to Late Cretaceous (Cox et al. 1969). The genus *Posidonomya* is separated into three genera; the large *Posidonomya* is assigned to Carboniferous, smaller *Peribositra* Kurushin and Trushchelev for Triassic and *Bositra* de Gregor for the Jurassic bivalves. Chen and Stiller (2011) regarded *Peribositria* Kurushin and Trushchelev as a junior synonym of *Bositra*.

Sarkar (1972) described four new species of *Posidonomya* from Rebak Island, Langkawi namely *Posidonomya elongata*, *Posidonomya dilatata*, *Posidonomya intermedia* and *Posidonomya conspicua*. Only *Posidonomya elongata* seems to be well-preserved but the rest are poorly preserved. He assigned these species to be Early Carboniferous in age. No holotypes have been designated and the species are considered invalid (article 73 of International Code Zoological Nomenclature). To date, the species have not been well understood.

The aims of this paper were to review and revise the stratigraphic position of redbeds based on the occurrence of *Posidonomya* and to establish its paleobiogeographic province in the Early Carboniferous.

# Posidonomya Occurrence in Northwest Peninsular Malaysia

*Posidonomya* has been recorded from redbeds exposed at Pulau Rabak Besar (Sarkar 1972; Yancey 1972) and Pulau Langgun (Jones 1981). In Perlis, *Posidonomya* was discovered in several earth quarries at Hutan Aji, Guar Sanai, Bukit Wang Kelian, and Hulu Pauh. It was also found from several earth quarries at Tunjang, Pokok Sena, Bukit Telaga Jatoh, Kampung Jelutong and Bukit Jambul in Kedah (Figure 1).

*Posidonomya* has a large shell (height approximately 40-50 mm and length about 45-55 mm). It is very thin and usually preserved as internal moulds. It has ovate to rhombic shells more or less equivalved with concentric undulation or growth lines. An umbo is located at the short hinge. Due to its delicate shells many features are not preserved. Hence it hinders from the proper identification of species. Most of the *Posidonomya* found in Perlis and Kedah exhibit external morphology very closely related to *Posidonomya becheri* Bronn (Figure 2). Three different forms are identified; they are *Posidonomya becheri* Bronn (Figure 2(a)), *Posidonomya* cf. *kochi* (von Koenen) (Figure 2(b)) and *Posidonomya* cf. *becheri* Bronn (Figure 2(e)). Other specimens are assigned as *Posidonomya* sp.

Hamada (1969, 1968) reported that *Posidonomya* was found together with other fossils namely the trilobite *Cyrtosymbole (Waribole) perlisensis* Kobayashi and Hamada, the brachiopods *Tornquistia burtonae* Hamada, *Malayanoplia demiluna* Hamada, *Malayanoplia convexa* Hamada, *Semenewia (?) orientalis* Hamada, *Perakia (?)* 

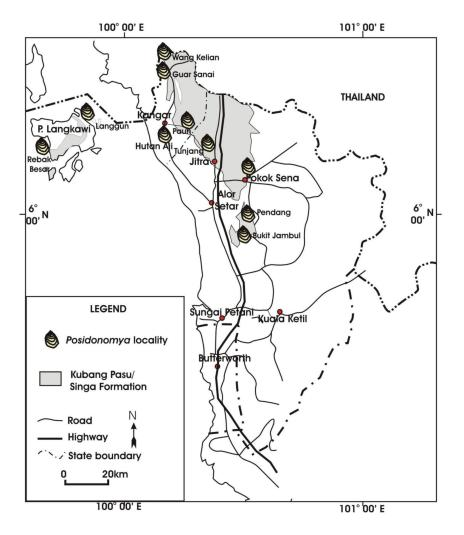


FIGURE 1. Distribution of Posidonomya in northwest Peninsular Malaysia

placentiformis Hamada, Langkawia jonesae Hamada, Echinocoeliopsis sculpta Hamada, Echinocoeliopsis ladjioidea Hamada and 'Emanuella' malayensis Hamada. All the brachiopod species described by Hamada are endemic and they are of little stratigraphic value.

# AGE OF POSIDONOMYA

Several different ages have been suggested for the *Posidonomya* beds of northwest Peninsular Malaysia. The *Posidonomya* bearing redbeds were considered as Middle to Late Devonian age (Hamada 1968;Yancey 1972); Late Devonian-Early Carboniferous (Hamada 1969; Jones et al. 1966) and Early Carboniferous (Gobbett 1973; Jones 1981; Sarkar 1972). Elsewhere, *Posidonomya* has been recorded from Early Carboniferous of Arkansas, North America (Gordon 1964), Ireland (Yates 1962), North England (Lebour 1885), Central Europe (Amler 2004), Poland (Nicolous 1963), Spain (Amler & Winkler Prins 1999), Morocco (Huvelin 1961), Turkey (Hoşgör et al. 2012; Okan & Hoşgör 2007), South China (Renjie & Daoping 1993) and Thailand (Lumjuan 1993; Reed 1920). Cox et al. (1969) also indicate the oldest *Posidonomya* is

Early Carboniferous. Amler (2004) has identified several species of *Posidonomya*, namely *Posidonomya becheri* Bronn, *Posidonomya kochi* (von Koenen), *Posidonomya corrugata* (Etheridge), *Posidonomya trapezoedra* Ruprecht as zonal markers for the Visean - Serpukhovian (Early Carboniferous). It is evident that the *Posidonomya* beds of the northwest Peninsular Malaysia representing the same age.

The outcrops at Guar Sanai, Bukit Tuntung and Bukit Meng show that the beds containing *Posidonomya* are located above of the bedded cherts which contain Tournaisian radiolarians (Basir & Zaiton 2011). This suggests that *Posidonomya* beds are younger than the Tournaisian (Figure 3).

## STRATIGRAPHIC IMPLICATIONS

Several thrust faults are observed in the lower part of the Kubang Pasu Formation at Guar Sanai and Hutan Aji areas in Perlis. There are repetitions of the redbeds containing the same fossil assemblage. The rock sequence must be properly mapped to avoid repetition of the same succession. The division of the lower part of the Kubang Pasu Formation




FIGURE 2. Posidonomya from northwest Peninsular Malaysia (Bar scale = 1cm). Posidonomya becheri Bronn (left valve, internal mould) from grey mudstone of the Kubang Pasu Formation, Hutan Aji, Perlis, (b) Posidonomya cf. kochi (von Koenen) (left valve, internal mould) from red mudstone Hulu Pauh, Perlis, (c) Posidonomya sp. juvenile (right valve, internal mould) from Guar Sanai, Perlis, (d) Posidonomya sp. (right valve, internal mould) from Ulu Pauh, Perlis, (e) Posidonomya cf. becheri (right valve, internal mould) from Bukit Meng, Pokok Sena, Kedah and (f) posidonomya sp. (left valve, internal mould) from Hutan Aji, Perlis




FIGURE 3. Lithologic log from three localities Guar Sanai, Bukit Tuntung and Bukit Meng showing the *Posidonomya* beds

into new formations such as, Chepor Formation, Binjal Formation, Telaga Jatoh Formation and Wang Kelian Formation by Meor and Lee (2005) is more confusing. The lithostratigraphic units are not properly described and their boundaries are not well defined. They are very difficult to identify in the field. Meor and Lee (2005) placed the Posidonomya bearing beds of the Chepor and Wang Kelian Formations into two different ages. The Chepor Formation was placed in the Upper Devonian and the Wang Kelian Formation was placed in Visean, Early Carboniferous. Both the Chepor and Wang Kelian Formations contain similar fossil assemblage and should be of the same age. The Binjal Formation was tentatively assigned to the Tournaisian without any fossil evident. It is underlying the Telaga Jatoh Formation. The Telaga Jatoh Formation is thin and is not suitable to be established as a formation. It is more appropriate to assign it as a member. Lee (2009) has abandoned most of the units except the Chepor Formation. Lee (2009) emended the Chepor Formation and divided it into two members namely Langgun Redbeds and Hutan Aji Member. Lee (2009) stated that the Langgun redbeds was Middle to Late Devonian age based on the occurrence of 'Emanuella' malayensis Hamada. 'Emanuella' malayensis Hamada is an endemic species which was found together with other faunas including Posidonomya (Hamada 1968). The occurrence of *Posidonomya* in the Langgun redbeds suggested that the age of the redbeds is Early Carboniferous. *Posidonomya* is a reliable index fossil for the Early Carboniferous age because its startigraphic range is wellestablished and it has worldwide distribution (Amler 2004; Hoşgör et al. 2012). The redbeds and all the Posidonomya bearing sedimentary sequence in northwest Peninsular Malaysia are now placed in the Early Carboniferous age (Figure 4). The stratigraphy of the lower part of the Kubang Pasu Formation at Guar Sanai has been reviewed and revised by Ong and Basir (2007).

The Langgun redbeds at Pulau Rebak Besar and Pulau Langgun in Langkawi form the basal part of the Singa Formation (Jones 1981) and have been included in the Rebak Member. The redbeds and other *Posidonomya* bearing rocks in Perlis and Kedah belong to the Kubang Pasu Formation.

Upper Devonian fossils have not been discovered. There is apparently a hiatus above the black dacryoconarid mudstone beds (Lalang Member sensu, Meor & Lee 2005). Ong and Basir (2007) suggested that the hiatus was developed due to erosion or non/slow deposition during the Middle and Late Devonian followed by deposition Tournaisian chert although no erosional features are observed in the hiatus. A rock succession in the Guar Sanai area, reflects the rise of sea-level and reach the maximum sea-level in the Middle and Late Devonian where the supply of clastic sediments was scarce and followed by deposition of Tournaisian pelagic radiolarian chert. Similar stratigraphic gap was recorded from the Pa Samed Formation in Peninsular Thailand where the Lower Devonian Member 1 (dacryoconarid beds) is overlain by Lower Carboniferous Member 2. The Middle and Upper Devonian sequence is apparently missing (Wongwanich et al. 2004). The gap was also observed in Satun Province, where the Lower Carboniferous redbeds of the Khuan Klang Formation is overlying the Lower Devonian black dacryoconarid mudstone of the Pa Samed Formation (Ridd. 2007).

The Kubang Pasu Formation is already established. Jones (1981) included the *Posidonomya* beds in the Kubang Pasu and Singa Formations. Basir and Zaiton (2011) proposed the lower boundary of the Kubang Pasu to be placed at the radiolarian chert layers which are widespread in Perlis and Kedah. The upper boundary of the Kubang Pasu Formation in Perlis is identified at Bukit Temiang, Bukit Chondong and Bukit Tengku Lembu. The new lithostratigraphic units identified within the Kubang Pasu Formation should be assigned as members rather than formations.

#### PALEOGEOGRAPHIC SIGNIFICANCE

*Posidonomya* was a pseudoplanktic bivalve which had a wide geographic distribution. It is a common fossil in shallow marine deposits, especially in shale and sandstones. In northwest Peninsular Malaysia, *Posidonomya* was discovered from shallow marine continental shelf in the Singa Formation to deep-sea fan environment in the Kubang Pasu Formation.

*Posidonomya* flourished and widely distributed during Early Carboniferous time. A worldwide distribution of the genus is very important for the paleobiogeographic interpretation. Geographic distribution of *Posidonomya* suggests that the genus was occupying the continental margin of Palaeo-Tethys during the Early Carboniferous which extended from North America, Europe, North Africa, Turkey, South China and Southeast Asia (Figure 5). *Posidonomya* is a good indicator for warm tropical and subtropical climate (Hoşgör et al. 2012). Verticle succession of the Singa Formation in Langkawi Islands from the

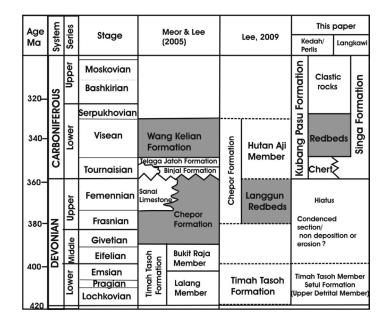


FIGURE 4. Stratigraphy of *Posidonomya* bearing redbeds in northwest Peninsular Malaysia

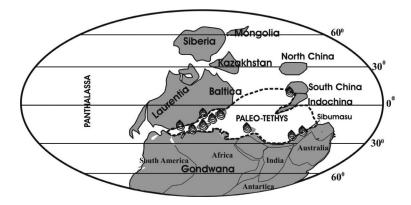


FIGURE 5. Paleogeographic map (Modified after Metcalfe 1996)

Distribution of *Posidonomya* in the Paleo-Tethys during Early Carboniferous based on various records from Arkansas, North America (Gordon 1964), Ireland (Yates 1962), North England (Lebour 1885), Central Europe (Amler 2004), Poland (Nicolous 1963), Morocco (Huvelin 1961), Turkey (Hoşgör et al. 2012; Okan & Hoşgör 2007), South China (Renjie & Daoping 1993) and Southeast Asia (Jones 1981; Lumjuan 1993; Reed 1920; Sarkar 1972; Yancey 1972)

222

*Posidonomya* redbeds to glacio-marine deposits (Stauffer & Lee 1986) and the occurrence of Lower Permian cold-water brachiopods (Mohd Shafeea & Asmaniza 2002) suggest the change in paleoclimate from warm in Early Carboniferous to cool climate in the Late Carboniferous and Early Permian. Similar event has been recorded in the Kubang Pasu Formation where diamictites are rare (Jones 1981) but the presence of *Monodiexodina shiptoni* (anti-tropical species) indicate a cool climate during Early Permian (Basir 1991).

#### CONCLUSION

Posidonomya was a pseudoplanktic bivalve which has short stratigraphic range in the Early Carboniferous and has a wide geographic distribution. It is a good index fossil and very important for age determination especially for the Upper Paleozoic sequence in northwest Peninsular Malaysia where the fossil assemblage is mostly dominated by endemic species. The redbeds which were previously thought to be Middle and Upper Devonian are now considered to be Lower Carboniferous. Similar rock succession was also recognized in Peninsular Thailand. Worldwide distribution of Posidonomya indicates its wide paleobiogeographic province in the Paleo-Tethys which located in tropical and subtropical belts. It suggests a warm paleoclimate prevailed in the Early Carboniferous of the Paleo-Tethys prior to cool climate during Late Carboniferous and Early Permian.

## ACKNOWLEDGEMENTS

I would like to thank Dr. Masatoshi Sone from the Department of Geology, University of Malaya for his constructive comments to improve this manuscript.

#### REFERENCES

- Amler, M.R.W. 2004. Bivalve biostratigraphy of the Kulm Facies (Early Carboniferous, Mississippian) in central Europe. *Newsletter on Stratigraphy* 40: 183-207.
- Amler, M.R.W. & Winkler Prins, C.F. 1999. Lower Carboniferous marine bivalves from the Cantabrian Mountains (Spain). *Scripta Geologica* 120: 1-45.
- Basir Jasin. 1991. Significance of Monodiexodina (Fusulinacea) in geology of Peninsular Malaysia. *Geological Society of Malaysia Bulletin* 29: 171-181.
- Basir Jasin & Zaiton Harun. 2011. Lower Carboniferous (Tournaisian) radiolarians from Peninsular Malaysia and their significance. *Geological Society of Malaysia Bulletin* 57: 47-54.
- Bronn, H.G. 1837. Lethaea Geognostica, oder Abbildungen und Beschreibungen der für die Gebirgs-Formationem bezeichnensten Versteinerungen Stuttgart: E. Schweizerbart's Verlagshandlung. p. 544.
- Bronn, H.G. 1828. Posidonia Becheri, eine neue fossile Muschel der Uebergangs-Periode. Zbl. Miner. 1: 262-269.
- Chen, J. & Stiller, F. 2011. An early *Daonella* from the Middle Anisian of Guangxi, southwestern China, and its phylogenetical significance. *Swiss Journal of Geoscience* 103(3): 523-533.

- Cox, L.R., Newell, N.D., Boyd, D.W., Branson, C.C., Casey, R., Chavan, A., Coogan, A.H., Dechaseaux, C., Fleming, C.A., Haas, F., Hertlien, L.G., Kaufman, E.G., Myra Keen, A., La Roucque, A., McAlester, A.L., Moore, R.C., Nuttal, C.P., Perkins, B.F., Puri, H.S., Smith, L.A., Soot-Ryen, T., Stenzel, H.B., Trueman, E.R., Turner, R.D. & Wier, J. 1969. *Treatise on invertebrate Palaeontology part N(1)*, *Mollusca 6, Bivalvia*, N489.
- Hamada, T. 1969. Late Paleozoic Brachiopods from Red Beds in the Malayan Peninsula. *Geology and Paleontology of Southeast Asia* 6: 251-264.
- Hamada, T. 1968. Ambocoeliids from Red Beds in the Malayan Peninsula. *Geology and Paleontology of Southeast Asia* 5: 13-25.
- Hoşgör, I., Okan, Y. & Göncüoğlu, M.C. 2012. Posidonia becheri Bronn, 1828 from the Tournaisian of SE Turkey: A palaeobiogeographic enigma. Comptes Rendus Palevol. 11: 13-20.
- Huvelin, P. 1961. Sur l'age Viseen superieur des schistes de Kettara et du jbel Sarhlef (Jebilet centrales, Maroc). Compte - rendu des Seances de la Societe geologique de France pp. 290-291.
- Gobbett, D.J. 1973. Upper Palaeozoic. In *Geology of Malay Peninsula*, edited by Gobbett, D.J. & Hutchison, C.S. New York: Wiley-Interscience. pp. 61-95.
- Gordon, M. 1964. Carboniferous Cephalopods of Arkansas. Geological Survey Professional Paper 460. Washington: U.S. Govt. Print. Office. p.173.
- Jones, C.R. 1981. Geology and mineral resources of Perlis, north Kedah and the Langkawi Islands. *Geological Survey of Malaysia Memoirs*. p. 17.
- Jones, C.R., Gobbett, D.J. & Kobayashi, T. 1966. Summary of fossil record in Malaya and Singapore 1900-1965. In *Geology and Palaeontology of Southeast Asia*, edited by Kobayashi, T. & Toriyama, R. Tokyo: University of Tokyo Press. 2: 309-359.
- König, C. 1805. Addition to M. Cavolini's these on Zostera oceanica L. Annals of Botany 2: 91-99.
- Lebour, G.A. 1885. IV.- Note on the *Posidonomya Becheri* beds of budle (Northumberland), with remarks on the distribution of the species. *Geological Magazine* 2: 73-76.
- Lee, C.P. 2009. Palaeozoic Stratigraphy. In *Geology of Peninsular Malaysia*, edited by Hutchison, C.S. & Tan. D.N.K. Kuala Lumpur: University of Malaya. pp. 55-86.
- Lumjuan, A. 1993. Permo-Carboniferous of northern Nakhon Si Thammarat. International Symposium on Mainland of Southeast Asia: Facies and Paleontology. pp. 219-224.
- Meor Hakif Hassan & Lee, C.P. 2005. The Devonian-Lower Carboniferous succession in Northwest Peninsular Malaysia. *Journal of Asian Earth Sciences* 24(6): 719-738.
- Metcalfe, I. 1996. Pre-Cretaceous evolution of SE Asian terranes. In Conference of Tectonic Evolution of Southeast Asia, edited by Hall. R. & Blundell, D. Geological Society of London Special Publication 106: 97-122.
- Mohd Shafeea Leman & Asmaniza Yop. 2002. Early Permian sequence from Sungai Itau quarry, Langkawi: Its age, depositional environment and paleoclimate implication. *Geological Society of Malaysia Bulletin* 46: 163-170.
- Nicolaus, H.J. 1963. Zur Stratigraphie und Fauna der crenistria-Zone im Kulm des Rheinischen Schiefergebirges. *Beihefte zum Geologischen Jahrbuch* 53: 1-246.
- Okan, Y. & Hoşgör, İ. 2007. Late Visean-Early Namurian bivalves from the Zonguldak Coal Basin, northwestern Turkey. *Turkish Journal of Earth Sciences* 16: 225-240.

- Ong, S.T. & Basir Jasin. 2007. Discovery of a Lower Devonian Dacryoconarid bed from Hill B, Guar Jentik, Perlis; Its significance and implications. *Geological Society of Malaysia Bulletin* 53: 1-6.
- Reed, F.R.C. 1920. Carboniferous fossils from Siam. *Geological Magazine* 57: 113-120.
- Renjie, Z. & Daoping, Y. 1993. Stratigraphic and paleobiogeographic summary of Carboniferous marine bivalves of China. *Journal of Paleontolology* 67: 850-856.
- Ridd, M.F. 2007. A geological traverse across Peninsular Thailand. *Journal of the Geological Society of Thailand* 1: 1-48.
- Sarkar, S.S. 1972. On *Posidonia* from Rebak Island, Langkawi, West Malaysia. *Geological Society of Malaysia Newsletter* 37: 5-9.
- Stauffer, P.H. & Lee, C.P. 1986. Late Paleozoic glacial marine facies in Southeast Asia and its implications. GEOSEA V Proceedings, *Geological Society of Malaysia Bulletin* 20: 363-397.
- Wongwanich, T., Boucot, A.J., Brunton, C.H.C., House, M.R. & Rachedoeuf, P.R. 2004. Numurian fossils (brachiopods, Goniatites) from Saturn Province, Southern Thailand. *Journal* of *Paleontology* 78: 1072-1085.

- Yancey, T.E. 1972. Devonian Fossils from Pulau Rebak Besar, Langkawi Islands, West Malaysia. *Geological Society of Malaysia Newsletter* 37: 10-12.
- Yates, P.J. 1962. The palaeontology of the Namurian rocks of Slieve Anierin, Co. Leitrim, Eire. *Palaeontology* 5(3): 355-443.

Pusat Pengajian Sains Sekitaran dan Sumber Alam Fakulti Sains dan Teknologi Universiti Kebangsaan Malaysia 43600 Bangi, Selangor D.E. Malaysia

\*Corresponding author; email: basirjasin@gmail.com

Received: 12 July 2013 Accepted: 13 August 2014